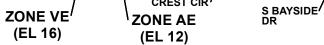


82°30'00"



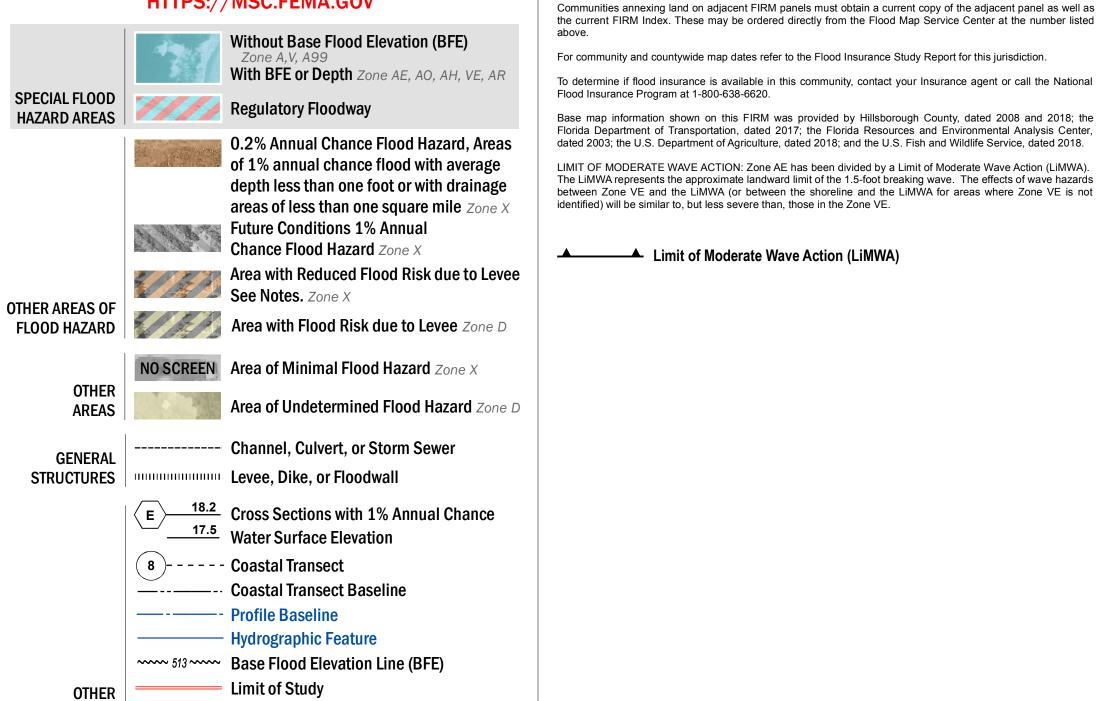
S ROOKMERE RD

## **FLOOD HAZARD INFORMATION**

## SEE FIS REPORT FOR DETAILED LEGEND AND INDEX MAP FOR FIRM PANEL LAYOUT THE INFORMATION DEPICTED ON THIS MAP AND SUPPORTING DOCUMENTATION ARE ALSO AVAILABLE IN DIGITAL FORMAT AT HTTPS://MSC.FEMA.GOV

**Jurisdiction Boundary** 

FEATURES




NOTES TO USERS

For information and questions about this Flood Insurance Rate Map (FIRM), available products associated with this FIRM, including historic versions, the current map date for each FIRM panel, how to order products, or the National Flood Insurance Program (NFIP) in general, please call the FEMA Map Information eXchange at 1-877-FEMA-MAP (1-877-336-2627) or visit the FEMA Flood Map Service Center website at https://msc.fema.gov.

Available products may include previously issued Letters of Map Change, a Flood Insurance Study Report, and/or

digital versions of this map. Many of these products can be ordered or obtained directly from the website.

## SCALE



NATIONAL FLOOD INSURANCE PROGRAM National Flood Insurance Program FLOOD INSURANCE RATE MAP HILLSBOROUGH COUNTY, FLORIDA and Incorporated Areas PANEL 334 OF 801 **Panel Contains:** COMMUNITY NUMBER PANEL SUFFIX TAMPA, CITY OF 120114 0334 **PRELIMINARY** 10/26/2018

**VERSION NUMBER** 2.4.3.5 **MAP NUMBER** 12057C0334J MAP REVISED

J