



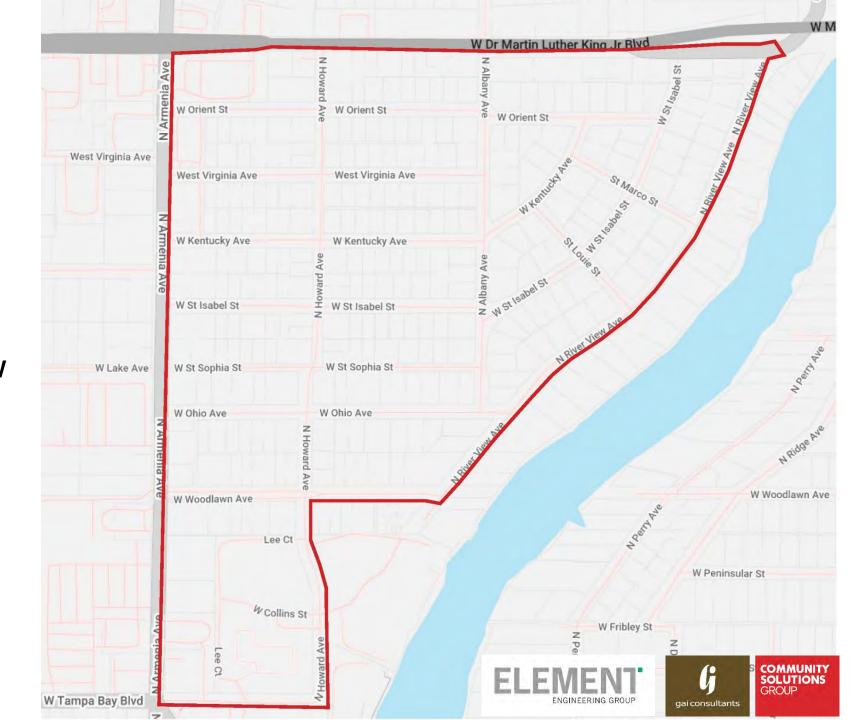
Welcome!

Tonight's Agenda Public Kickoff Meeting

February 2, 2023

- 1. Tampa MOVES
- 2. Project Overview
- 3. Goals for Tonight
- Neighborhood Review
- 5. Your Input and Ideas

Next Steps







Meet the Team





Jorge Uy, P.E., PTOE City Lead Project Manager



Lara Bouck, P.E., AICP Chief Production Engineer



Aiah Yassin, AICP Mobility Project Engineer



Consultant
Transportation &
Civil Engineering



Derek Gil, P.E. President, Principal in Charge



Christina Boulnois, P.E., PTOE, CPM Senior Traffic Engineer





Sub-Consultant Community Planning & Landscape Architecture



Pete Sechler, PLA, AICP Director, GAI / CSG



Ruth Perry, PLA Project Manager



Keith Oropeza, PLA Landscape Architect



Paloma Prieto Landscape Designer




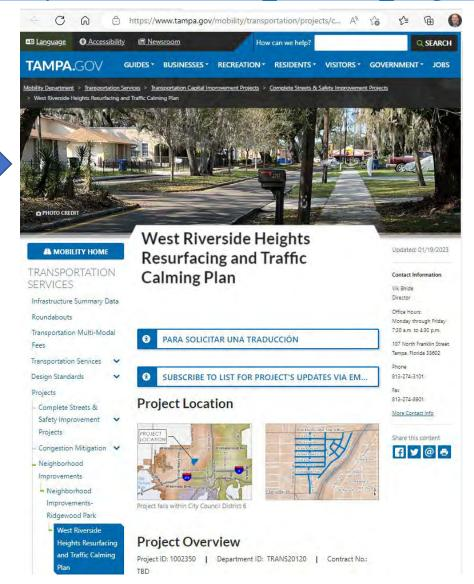
Ana Oropeza, SEGD Digital Graphics



Get Connected

https://www.tampa.gov/mobility/transportation/projects/complete-streets/west_riverside_heights









Existing Transportation Assets



2,250 miles of roads



154
miles of
bike facilities



51 bridges



41,000 streetlights



88,000 street signs



69 crosswalks with RRFBs



1,000 miles of sidewalk



65 school zones



587 intersections



277 miles of alleys

Source: https://www.tampa.gov/mobility/transportation/numbers



Tampa's Transportation Funding Sources







Local Option Gas Tax primary funding source

80% of overall funds

Property Taxes do not fund transportation



\$11 million/year

on average



Our primary funding source is stagnant.



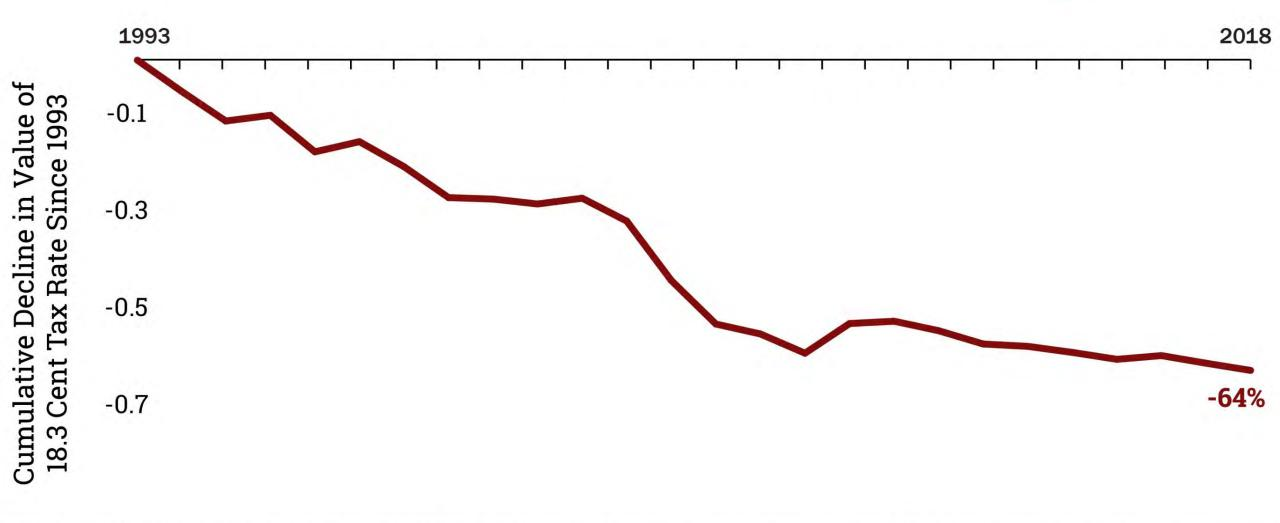
1 gallon of gas



18.3 cents



Purchasing Power of Federal Gas Tax Rate Has Fallen by Nearly Two-Thirds Because of Inflation and Fuel-Efficiency Gains



Source: Institute on Taxation and Economic Policy (ITEP) analysis of data from the Federal Highway Administration (FHWA), Energy Information Administration (EIA), and Congressional Budget Office (CBO).





Mobility Department

Vision: Our vision is to deliver the highest quality transportation and stormwater services to enhance the safety and quality of life within our community.

Mission: Our mission is to provide safe, reliable, and efficient multimodal connectivity, enhanced water quality and flooding relief within the City of Tampa by optimizing resources, implementing best practices, and leveraging innovative technologies.





Your Vision for Tampa = Tampa MOVES

M

MOBILITY FOR ALL

Everyone should have access to quality transportation choices.

O

OPPORTUNITY

Connect people to jobs and economic opportunities.

V

VISION

Bevisionary and dream big! Create a healthy, sustainable, and resilient future.



EQUITY

Remove barriers and improve transportation for people who need it most

S

SAFETY

Safety is our first priority. One death or injury on our streets is one too many.







Doing More with Less

















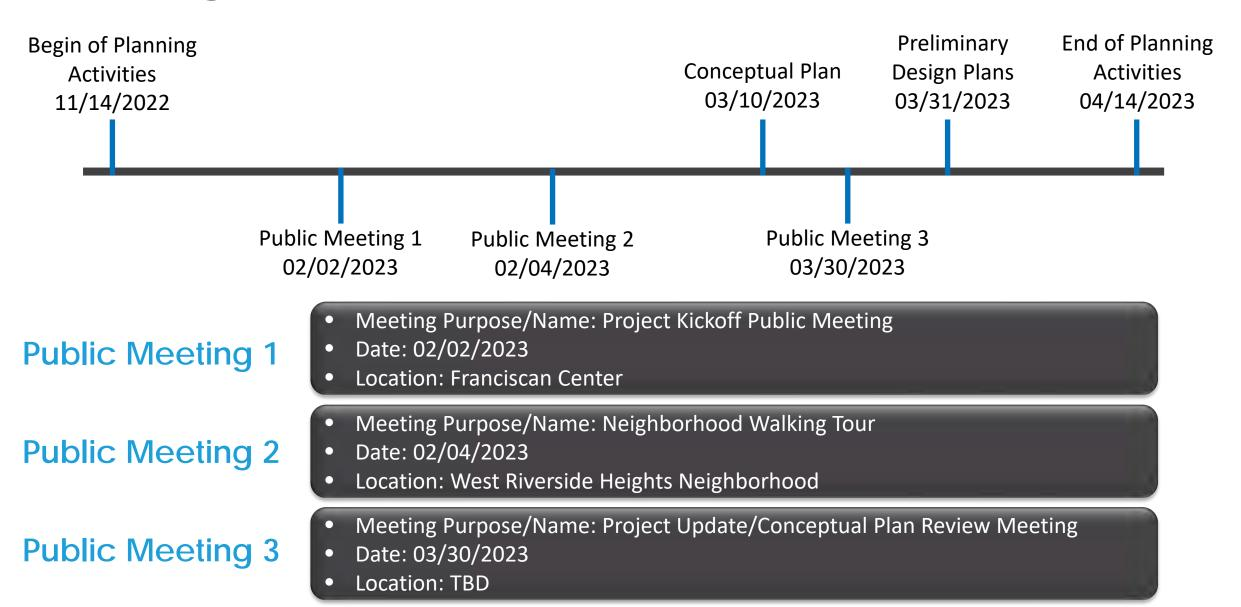
Project Overview

West Riverside Heights Resurfacing and Traffic Calming Plan

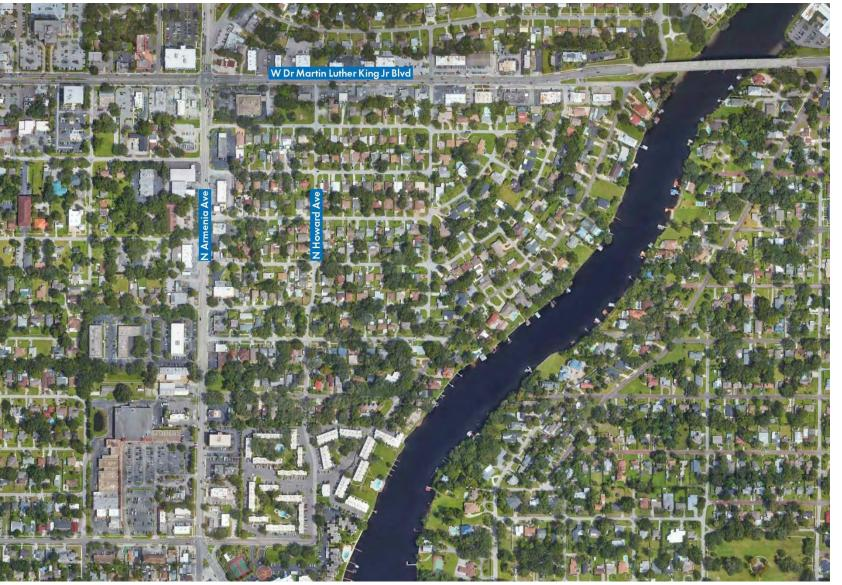
- 1. Resurface all Streets
- 2. Improve Drainage / Inlets
- 3. Some Curb & Gutter at Inlets
- 4. Improve Sidewalks & Crossings
- 5. Consider Traffic Calming Needs
- 6. Consider Bike Route Markings
- 7. Other Street / Access Needs?



Neighborhood Public Outreach



Looking Holistically and at the Details





Coordinated with other Local Initiatives City of Tampa Water and Wastewater Improvements



WEST RIVERSIDE HEIGHTS AREA WATER MAIN IMPROVEMENTS

August 2022

NOTICE TO RESIDENTS AND PROPERTY OWNERS

The FY20 CIP Water Main Improvements Project is part of the City's Capital Improvement Program (CIP), which includes the design and construction of upgrades to existing water mains and associated equipment that are aged and/or undersized to meet current demand.

As part of this project, the City will be making improvements in your area (see map below) that include the replacement of approximately 9,747 linear feet of water main pipe.

PRE-CONSTRUCTION ACTIVITIES

Beginning Monday, August 29, 2022, field crews will begin pre-construction activities that include survey work and utility locations. Pre-construction activities are anticipated to be completed by early September 2022, weather premitting.



WHAT TO EXPECT DURING PRE-CONSTRUCTION PHASE

- Activities to occur within the public rightof-way
- Flagging operations to aid traffic flow, as needed
- Access to residential properties will be maintained at all times
- No anticipated interruptions to trash and recycling collection or mail delivery

VISIT THE PROJECT WEBSITE



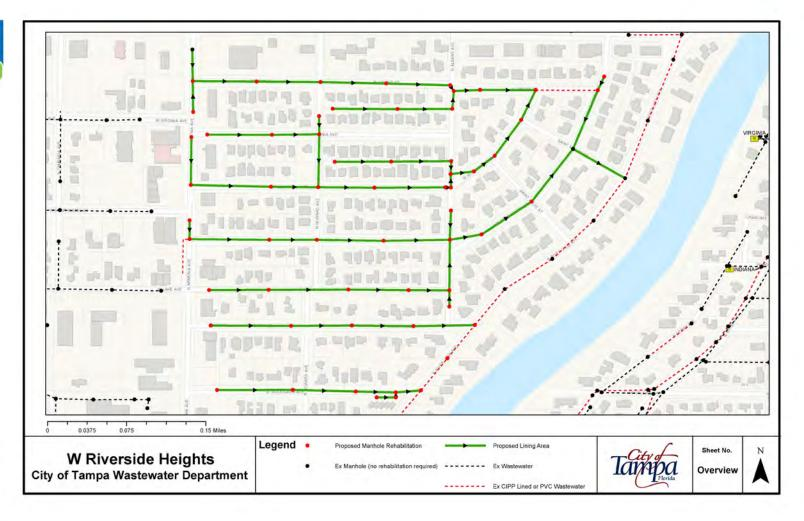
For project updates and notifications, scan the QR code to visit the project website.

QUESTIONS? CONTACT US!

For questions or concerns regarding water main construction activities, please contact our Community Outreach Specialist.

(813) 649-3384

info@tampawaterfy20cip.com



Transforming Tampa's





















Unusual Intersections









How well do the streets work?









What is Traffic Calming?

Traffic Calming is the use of design elements that promote slower driving, while adding character to the community and a safer environment for walking, cycling and driving.

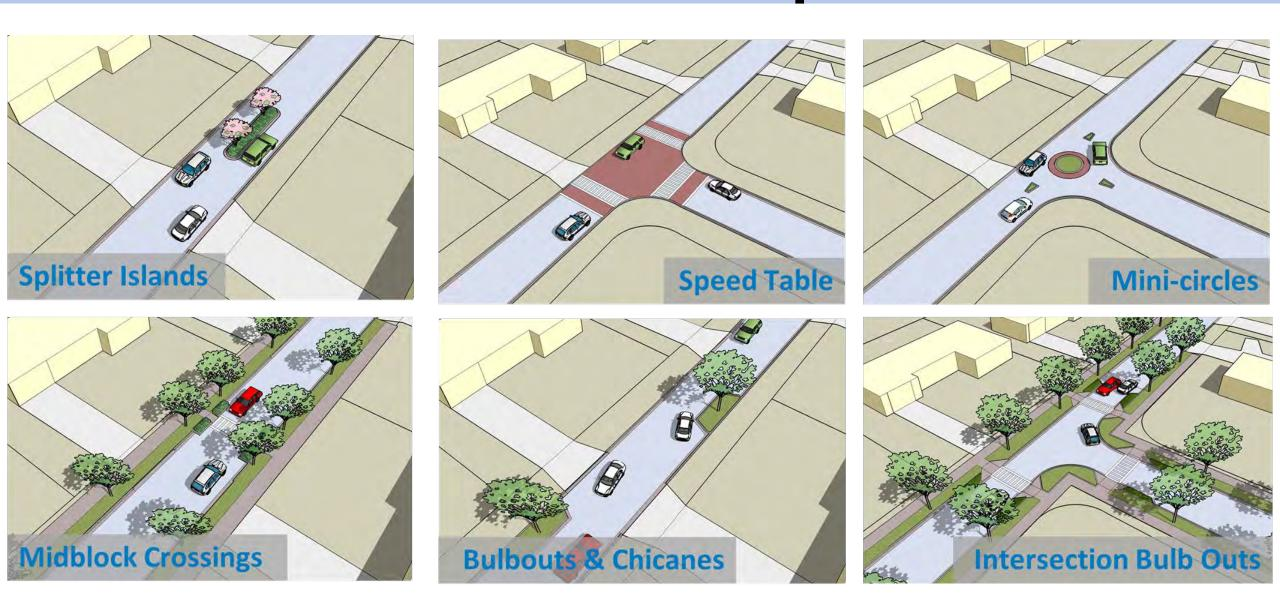
Traffic Calming encourages driving habits on the terms of the neighborhood.

Auto access is maintained, but balanced with the needs of other modes of transportation and ages groups.





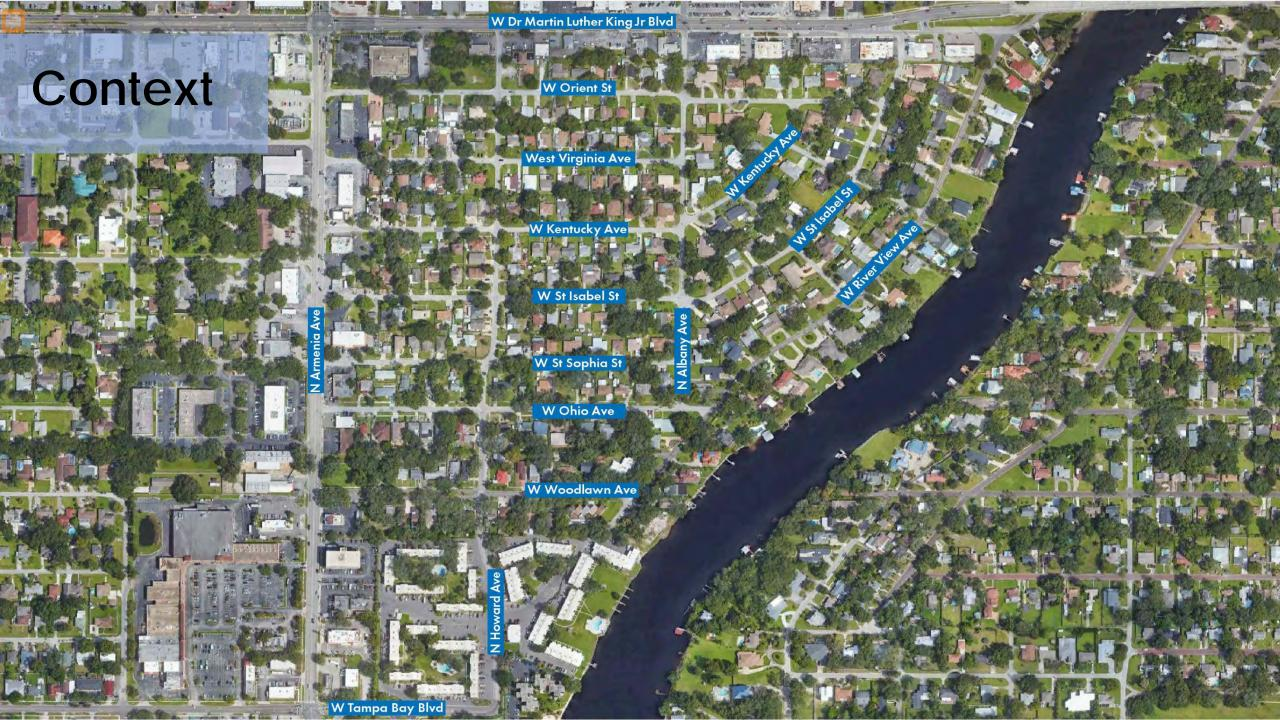
What are the Techniques?



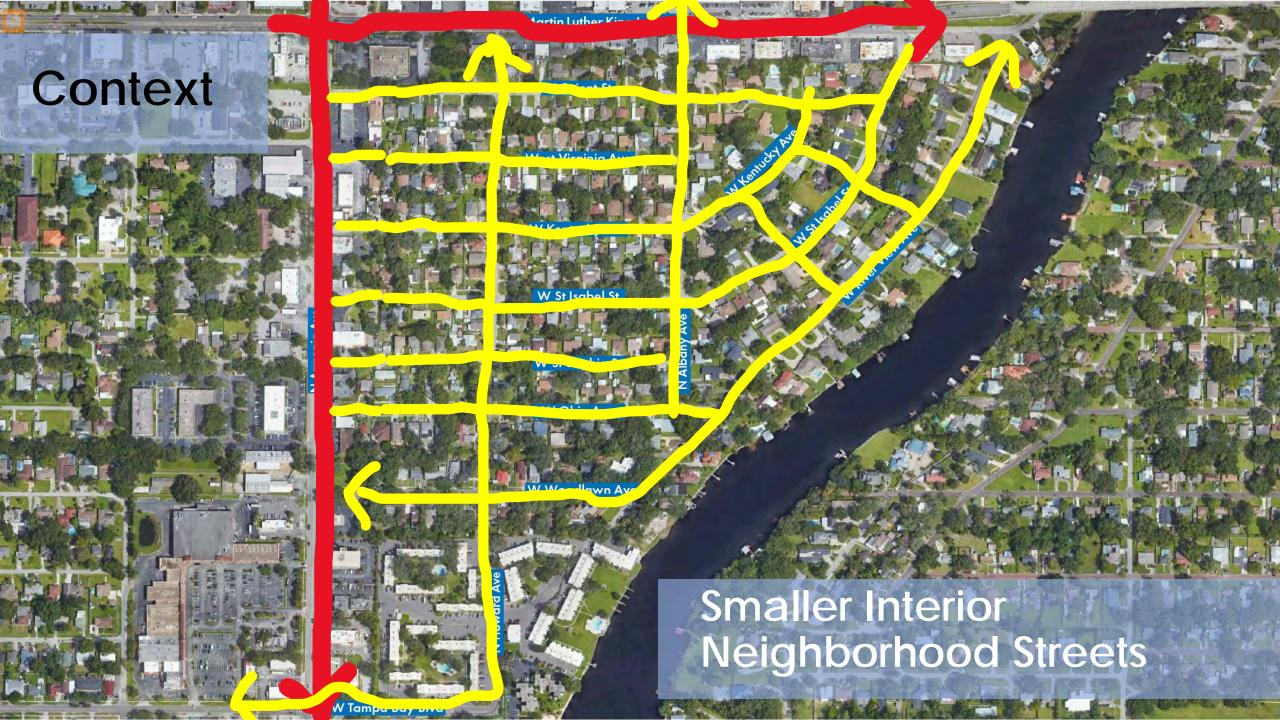




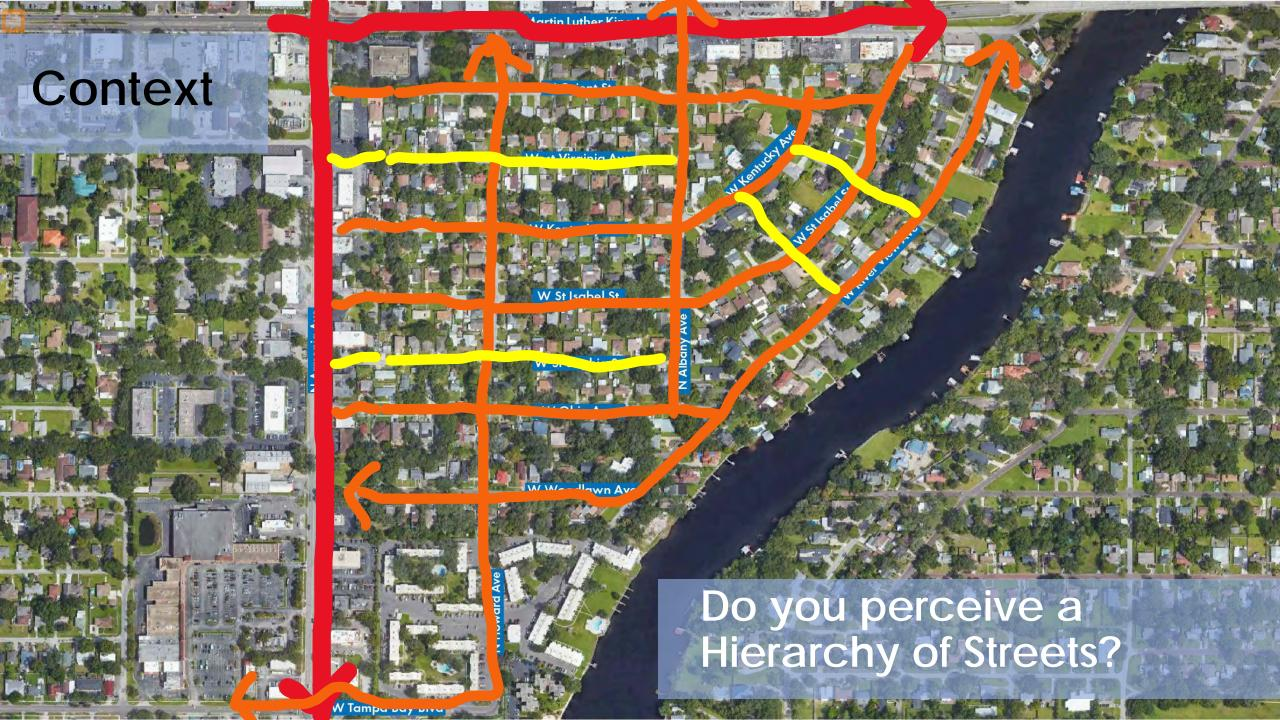


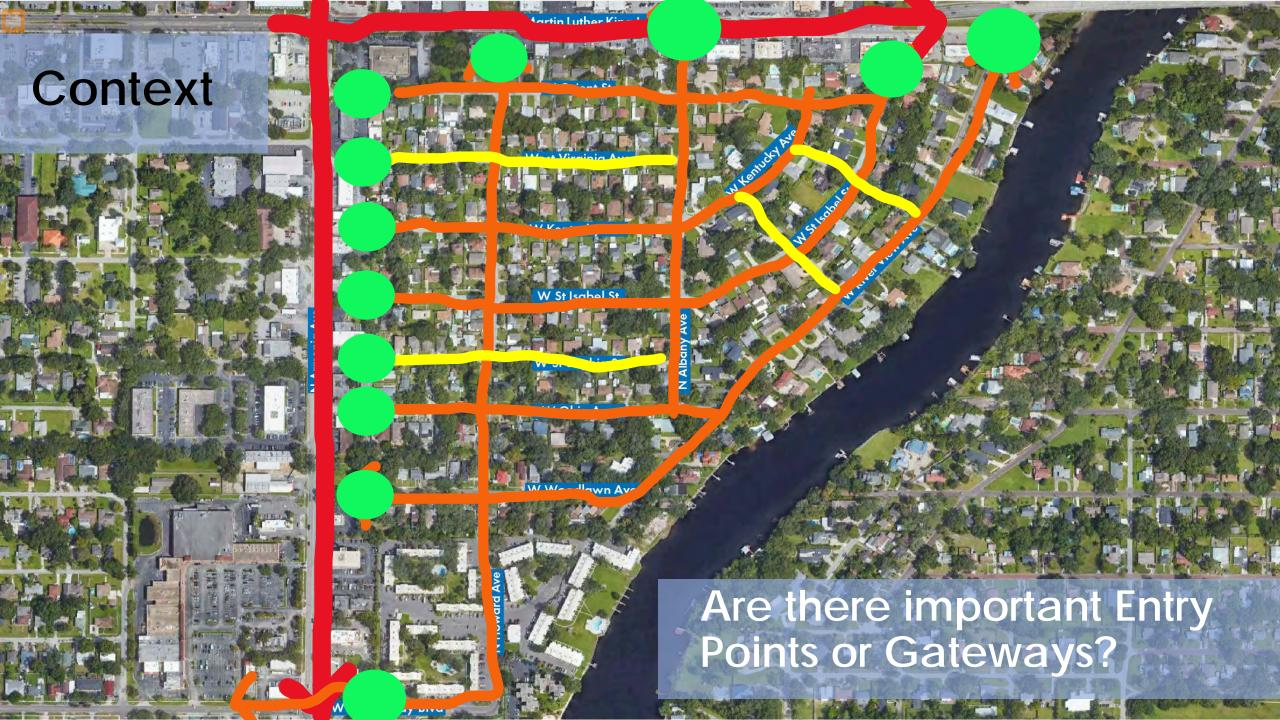


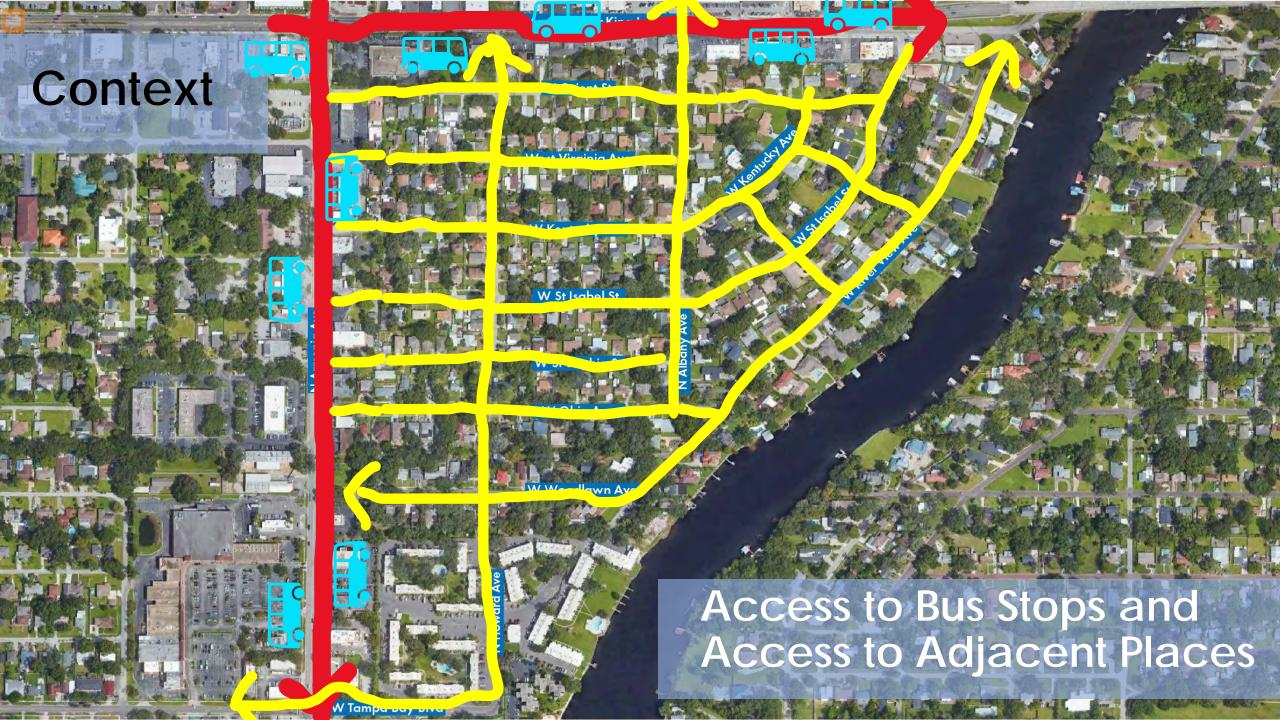


















Join us on Feb 4th at 10AM - Noon

Walking Tour with Residents Meet at St. Isabel / N. Albany



