TYPE 1 CATEGORICAL EXCLUSION

650-050-12 ENVIRONMENTAL MANAGEMENT 06/17

CHECKLIST

Financial Management No. 449008-4-54-01
FAP No . Not <u>Av</u> ailable
CE Number: ⊠(c) (3) or □ (d)
Title: TAMPA MULTI-MODAL NETWORK & SAFETY IMPROVEMENTS BUILD - PHASE 4
Work Mix: URBAN CORRIDOR IMPROVEMENTS
District: FDOT District 7

County: Hillsborough County
Project Description:

Project Description:

The City of Tampa is proposing the development of the Multi-Modal Network and Safety Improvement Project (West River District) as part of a Better Utilizing Investments to Leverage Development (BUILD) direct recipient grant awarded by Federal Highway Administration (FHWA). The project as proposed will complete the City of Tampa's remaining segments of a 12.2-mile pedestrian and bicycle facility through important multi-modal and transportation safety network improvements and create a continuous transportation route along the Hillsborough River. The multi-modal path will expand connections and provide a variety of safe mobility options for pedestrians and bicyclists between several neighborhoods and employment centers. The project proposes safer and expanded alternative transportation paths by including new pavement, guardrails, lighting, landscaping, living shorelines, and repair/replacement of seawalls as needed.

The City of Tampa Multi-Modal Network and Safety Improvement Project (West River District) consists of six phase segments of independent utility. The information included within this environmental checklist is for for Phase 4: Rome Ave from Platt St to Columbus Drive.

The City of Tampa has presented to numerous organizations and neighborhoods as part of the community and stakeholder outreach for the West River District BUILD grant project over the last 10+ years. The planning and public involvement process began with The InVision Tampa "Tampa Center City Plan: Connecting Our Neighborhoods and Our River for Our Future".

The InVision Tampa planning team hosted a series of community knowledge exchanges and meetings, neighborhood charettes, one-on-one dialogues, I-town hall meetings, and online and social channels for greater outreach to ensure input from various audiences including traditionally marginalized communities. The most important community issues and topics that were identified included the Hillsborough River and waterfront, Center City neighborhoods, Tampa's Downtown Core, livable streets and community linkages, and transit.

Note: The items below consider the requirements described in 23 CFR § 771.117 (c) and (d) for listed Categorical Exclusions (CEs). The constraints of 23 CFR § 771.117(e) are addressed in this form for CEs identified as 23 CFR § 771.117 (c) (26), (27) and (28) or (d) list projects.

This action **will not** induce significant impacts to planned growth or land use for the area; travel patterns; involve significant air or water quality impacts; or cause substantial controversy on environmental grounds.

Verified

Right of Way (ROW)
 Within existing ROW

Comments:

TYPE 1 CATEGORICAL EXCLUSION CHECKLIST

650-050-12 ENVIRONMENTAL MANAGEMENT 06/17

Initial ROW Certification with Exceptions, based on the City Concept Plans, has been submitted to FHWA. The final ROW Certification will be submitted for review and approval during the design.

[4 - 449008-4-54-01 Segment 4 SIGNED ROW Cert]

2. Wetland impacts that would require a permit from the U.S. Army Corps of Engineers (USACE) under the Clean Water Act, Section 404, 33 U.S.C. § 1344 and/or section 10 of the Rivers and Harbors Act:

No Wetland(s) Present/ No Impacts

Comments:

N/A

3. Bridge permits required from the United States Coast Guard (USCG):

No Waterway Crossing

Comments:

N/A

4. The project involves a floodplain encroachment other than functionally dependent uses (e.g., bridges, wetlands) or actions that facilitate open space use (e.g., recreational trails, bicycle and pedestrian paths):

Functionally Dependent Use or Facilitate Open Space Use

Comments:

N/A

5a. Does the project involve a Wild and Scenic River or Study River?

No, the project does not involve a river designated as a Wild and Scenic, or Study River

Comments:

N/A

5b. Will the action involve a river on the Nationwide Rivers Inventory (NRI)?

No, the project will not involve a river on the NRI

Comments:

N/A

6. Section 7 of the Endangered Species Act (ESA) of 1973, as amended, or Magnuson-Stevens Fishery Conservation and Management Act (MSFCMA):

ESA listed species and/or Essential Fish Habitat (EFH) present

[X] Used key, no consultation required

Names of Species:

Eastern indigo snake

[X] Determination of No Effect

Names of Species:

Florida grasshopper sparrow, Wood stork, Florida scrub-jay, Adubon's Crested Caracara, Rufa Red Knot, Eastern Black Rail, Piping Plover, Florida golden aster, Florida bonamia, Pigmy fringe-tree.

TYPE 1 CATEGORICAL EXCLUSION CHECKLIST

Comments:

One Natural Resource Evaluation Report (NRE) was completed for all phases of the project (Phases 1 - 6) and was submitted to FHWA on October 11, 2022. It is anticipated that the project (specifically within Phase 4) will have no effect on the following federally protected species: Florida grasshopper sparrow, Wood stork, Florida scrub- jay, Audubon's Crested Caracara, Rufa Red Knot, Eastern Black Rail, Piping Plover, Florida golden aster, Florida bonamia, and Pigmy fringe-tree.

It was also determined that the project may affect, not likely to adversely affect the following federally protected species following commitments outlined within the NRE: Eastern indigo snake.

Commitments outlined within the NRE include the following.

- The most recent version of the USFWS Standard Protection Measures for the Eastern Indigo Snake, will be implemented to assure that the Eastern indigo snake will not be adversely impacted by the project.
- Water quality impacts from construction will be avoided and minimized through the implementation of Best Management Practices (BMPs) including, but not limited to, construction phasing, sediment barriers, floating turbidity curtains, silt fences, and other techniques identified by the regulatory agencies during permitting.
- 7. Will the action impact any properties protected by Section 4(f) pursuant to 23 CFR § 774? No potential Section 4(f) properties present

Comments:

N/A

8. Historic and/or Archaeological Resources protected under Section 106 of the National Historic **Preservation Act**

Determination of "No Adverse Effect"

Comments:

One Cultural Resource Assessment Survey (CRAS) was completed for all phases of the project (Phases 1 - 6). It was determined that the project will have no adverse effect on historic properties that are listed in or eligible for listing in the NRHP. The project will also not have an adverse effect on any resources within the APE that have insufficient information to determine NRHP eligibility. FDOT sent the CRAS to SHPO on June 7th, 2022 and SHPO concurred with these findings on June 15th, 2022

[3 - West River District CRAS SHPO Concurrence]

9. **Noise considerations**

The project does not require a Noise Analysis

Comments:

N/A

10. **Contamination Considerations**

STATE OF FLORIDA DEPARTMENT OF TRANSPORTATION TYPE 1 CATEGORICAL EXCLUSION CHECKLIST

650-050-12 ENVIRONMENTAL MANAGEMENT 06/17

[X] The project was evaluated.

Comments:

One Contamination Screening Evaluation Report (CSER) was completed for all phases of the project (Phases 1 - 6). Within Phase 4, one site was rated as having a "High" potential for contamination impact, 3 sites were rated as having a "Medium" potential for contamination impact, 10 were rated as having a "Low" potential for contamination impact, and five were rated as having "No" potential for contamination impact.

The following sites were rated Medium and High: Site 35 - Deluxe Cleaners and Laundry (Medium), Site 45 - Tarpon Chemical and Supply (High), Site 46 - West Arch Street (Medium), Site 49 - Tampa City - DPW Fleet Maintenance Division #3 (Medium)

Prior to the start of construction, the current status of all sites identified during this evaluation will be updated by reviewing the regulatory databases. All sites that currently have active USTs and/or ASTs will be re-evaluated prior to any land acquisition. In addition, a field reconnaissance will be conducted for the project segments to verify that the site conditions or the land use has not changed. Further environmental investigations will be considered on any site rated "Medium" or "High" if land acquisition or construction that results in soil disturbance is proposed.

Additional testing will be required for the medium and high listed sites mentioned above as outlined within the CSER document.

[1 - West River District Technical Memorandum CSER May 2022_Final]

11. Planning Consistency

This Project was reviewed for fiscal constraint and determined to have committed, available or reasonably available funds for the implementation of all the phase(s) of the Project within the time period anticipated for completion of the Project. [23 CFR Part 450]

FHWA fully obligated BUILD funds for this project in July 2022. In accordance with the Grant Agreement, the remaining funds (local match) have been committed from the City. Therefore the project has been fully funded for construction. The project is also included in the TIP and is attached to the Type 1 CEs. The project is not currently within the LRTP.

[3 - TIP]

12. Project Commitment Record

[5 - PCR Phase 4]

TYPE 1 CATEGORICAL EXCLUSION CHECKLIST

650-050-12 ENVIRONMENTAL MANAGEMENT 06/17

The following is a list of any supporting activities (e.g., field reviews, as appropriate, etc.), reports, or technical studies that were prepared and are included in the project file that were necessary to support the conclusions reached on the checklist:

- 1 West River District Technical Memorandum CSER May 2022_Final 44900845401-CE1-D7-West_River_District_Technical_Memorandum_CSER_May_2022_Final-2022-0602.pdf
- 2 TIP 44900845401-CE1-D7-TIP-2022-1116.pdf
- 3 West River District CRAS SHPO Concurrence 44900845401-CE1-D7-West_River_District_CRAS_SHPO_Concurrence-2022-0909.pdf
- 4 449008-4-54-01 Segment 4_SIGNED ROW Cert 44900845401-CE1-D7-449008-4-54-01_Segment_4_SIGNED_ROW_Cert-2022-1116.pdf
- 5 PCR Phase 4 44900845401-CE1-D7-PCR_Phase_4-2022-1202.pdf

Based on the information presented in this document and the associated documents provided by the grantee or their designee, and based on FHWA's past experience with similar actions, FHWA has determined that actions described herein do not have a significant effect on the human or natural environment.

Signed: ______
For: Jamie Christian, PE
Division Administrator
FHWA Florida Division

Cultural Resources Assessment Survey (CRAS) SHPO Concurrence Letter



RON DESANTIS GOVERNOR 11201 North McKinley Drive Tampa, FL 33612 JARED W. PERDUE, P.E. SECRETARY

June 7, 2022

Timothy A. Parsons, Ph.D., Director State Historic Preservation Officer Florida Division of Historical Resources 500 South Bronough Street Tallahassee, FL 32399-0250

Attention: Alyssa McManus, Transportation Compliance Review Program

Re: Cultural Resource Assessment Survey (CRAS) for Tampa Multi-modal Network

and Safety Improvements (West River District)

Financial Management No. (FMN): 449008-1 through 449008-6

Federal Aid Project No.: Not Listed

Dear Dr. Parsons:

The City of Tampa, in coordination with Florida Department of Transportation (FDOT), District Seven, is planning the Tampa Multi-modal Network and Safety Improvements, West River District, project in Hillsborough County, Florida. The project is federally funded via a Direct Recipient BUILD Grant. The proposed project will complete the remaining segments of a 12.2-mile pedestrian and bicycle transportation route. The multi-modal path will include new pavement, guard rails, lighting, landscaping, and seawall repair or new seawall installation. All improvements are to be contained within existing right-of-way (ROW) and easements. Time extensions to two expiring existing easements are being finalized with the University of Tampa and the Tampa Hillsborough Expressway Authority.

Enclosed is one copy of the CRAS (June 2022) that was prepared for the above referenced project, two (2) Florida Master Site File (FMSF) forms (8HI11519 and 8HI15273), a Survey Log Sheet, and a CD containing an electronic version of these files.

On behalf of the City of Tampa, HNTB prepared a CRAS for the project. The purpose of the CRAS was to identify the presence of resources listed in or considered eligible for listing in the National Register of Historic Places (NRHP) according to the criteria set forth in 36 CFR 60.4 and if applicable, to apply the Criteria of Adverse Effect, as set forth in 36 CFR 800.5(a)(1) to the project. Principal Investigators meet the Secretary of the Interior's Professional Qualification Standards (48 FR 44716).

For the proposed West River Multi-Modal Network and Safety Improvements project the Area of Potential Effects (APE) for the archaeological survey included approximately 1.35 miles of

Timothy A. Parsons, Ph.D., Director Tampa Multimodal Network and Safety Improvements Hillsborough County, Florida FMN.: 449008-1 through 449008-6 June 7, 2022 Page 2 of 4

undeveloped corridor. The width of the survey area varied but in general, a single centrally located transect was required to provide systematic coverage of the APE. Due to the nature of the proposed project and its minimal potential direct and indirect effects to historic resources, the APE for historic resources survey was confined to the existing ROW for the approximately 1.35 miles of proposed multi-modal path.

The archaeological survey identified one new Archaeological Occurrence (AO-1). Archaeological Occurrence-1 (AO1) may contain intact buried deposits since artifacts were recovered below the disturbed Stratum I soils. As an Archaeological Occurrence, this resource was not recorded as a site and is therefore not evaluated for NRHP-eligibility. The location of a portion of previously identified site 8HI86 was revisited, but the portion within the APE is currently built environment, and no evidence of the site was identified.

Background research and the architectural field survey resulted in the identification and evaluation of three NRHP listed resources, one of which is also a locally designated resource; two previously determined eligible historic bridges; and one previously recorded linear resource. The listed resources are the Michigan Avenue Bridge (8HI00672), the Lafayette Street Bridge (8HI00640), and the overlapping NRHP and locally designated Hyde Park Historic Districts (8HI01050). The two previously determined eligible historic bridges are the Platt Street Bridge (8HI0862) and the Brorein Street Bridge (8HI11540). The previously recorded linear resource is the former Atlantic Coast Line Railroad (8HI11519). In addition, one new historic linear resource was identified, Abandoned Rail Segment (8HI5273). The portion of 8HI11519 within the APE has insufficient information to determine NRHP eligibility. The portion of 8HI15273 is considered ineligible for listing in the NRHP.

As a result of background research and the field survey, the project will have no adverse effect on historic properties that are listed in or eligible for listing in the NRHP. The property will also not have an adverse effect on the portion of 8HI11519 within the APE that has insufficient information to determine NRHP eligibility.

I am requesting your concurrence with our evaluation that the **Tampa Multi-modal Network** and **Safety Improvements (West River District)** project will result in a finding of *no adverse effect*.

This information is being provided in accordance with the provisions of the National Historic Preservation Act of 1966 (as amended), which are implemented by the procedures contained in 36 CFR, Part 800, as well as in accordance with the provisions contained in the revised Chapter 267, *Florida Statutes*.

The environmental review, consultation, and other actions required by applicable Federal environmental laws for this project are being, or have been, carried out by the FDOT pursuant to 23 U.S.C. § 327 and a Memorandum of Understanding dated December 14, 2016, and executed by the Federal Highway Administration (FHWA) and FDOT.

Timothy A. Parsons, Ph.D., Director Tampa Multimodal Network and Safety Improvements Hillsborough County, Florida FMN.: 449008-1 through 449008-6 June 7, 2022 Page 3 of 4

If you have any questions, or if I may be of assistance, please contact me at (813) 975-6637 or crystal.geiger@dot.state.fl.us.

Sincerely,

Cuptal Leigen

Crystal Geiger Environmental Specialist III Cultural Resource Coordinator

Enclosures

cc: Robin Rhinesmith, FDOT

Sarah K. Guagnini, Atkins Nina Mabilleau, City of Tampa Deena Woodward, FDOT OEM

Phillip Quirk, HNTB

Timothy A. Parsons, Ph.D., Director Tampa Multimodal Network and Safety Improvements Hillsborough County, Florida FMN.: 449008-1 through 449008-6

June 7, 2022 Page 4 of 4

The State Historic Preservation Officer finds the attack Survey (CRAS) complete and sufficient and content the recommendations and findings in this letter for Or, the SHPO finds the approximation insufficient information.	oncurs / does not concur with SHPO / FDHR Project File Number
In accordance with the Programmatic Agreement amount and FDOT Regarding Implementation of the Federal providing concurrence with a finding of No Historic Federal whole, or to No Adverse Effect on a specific historic de minimis Section 4(f) finding at its discretion for the	Il-Aid Highway Program in Florida, if Properties Affected for a project as a property, SHPO shall proceed with a
SHPO Comments:	
Kelly L. Chase Digitally signed by Kelly L Chase, DSHPO DR cn=Kelly L Chase, DSHPO, o, ou, enail=kelly chase@dos.myflorida.com, c=US Date: 2022.06.15 09:1801 -04007	6.15.2022
Timothy A. Parsons, Ph.D., Director	Date
Florida Division of Historical Resources	

Contamination Screening Evaluation Report (CSER) Technical Memorandum (Provided under separate cover)

Hillsborough County Transportation Planning Organization (TPO) Transportation Improvement Program (TIP) Funding Documentation

City of Tampa 5 Year TIP Hillsborough County, District 7

City of Tampa

Item Number: T1001593 Description: West Davis Bridge

Project Length: Extra Description: This project provides for the replacement of an existing bridge at West Davis Boulevard.

Type of Work: Bridge replacement

Type of Work: Trails and multi use path

NON-SIS

Fund	<2023	2023	2024	2025	2026	2027	>2027	All Years
- Managed by City of Tampa								
	\$0	\$0	\$440,000	\$440,000	\$440,000	\$0	\$0	\$1,320,000
Totals:	\$0	\$0	\$440,000	\$440,000	\$440,000	\$0	\$0	\$1,320,000
Item T1001593 Totals:	\$0	\$0	\$440,000	\$440,000	\$440,000	\$0	\$0	\$1,320,000

Item Number: T1002096 Description: BUILD

Project Length: Extra Description: This project provides for construction of multi-use paths along the west side of Hillsborough River (btw Platt St

and Rome Ave) and through Ridgewood Park, and complete street and safety improvements on Platt St, Rome

Ave, and Columbus Dr.).

NON-SIS

Fund	<2023	2023	2024	2025 2026 2027		2027	>2027	All Years	
- Managed by City of Tampa									
	\$24,885,000	\$1,900,000	\$1,900,000	\$1,315,000	\$0	\$0	\$0	\$30,000,000	
Totals:	\$24,885,000	\$1,900,000	\$1,900,000	\$1,315,000	\$0	\$0	\$0	\$30,000,000	
Item T1002096 Totals:	\$24,885,000	\$1,900,000	\$1,900,000	\$1,315,000	\$0	\$0	\$0	\$30,000,000	



City of Tampa Right of Way (ROW) Certificate

CITY OF TAMPA

RIGHT OF WAY Page 1 of 2

INITIAL DESIGN BUILD CERTIFICATION WITH EXCEPTION(S)

R/W ITEM/SEGMENT NO.:	MANAGING DISTF	RICT:
CONSTRUCTION ITEM/SEGMENT NO.: 449008-4-54-01		
F.A.P. NO. (Construction):	STATE ROAD:	N/A (Not Applicable)
COUNTY: Hillsborough	DESCRIPTION:	TAMPA MULTI-MODAL NETWO
LETTING DATE:	AND SAFETY	'IMPROVEMENTS BUILD - SEGMEN
The undersigned hereby certifies as follows: This is an initial Design Build certification with exception(s). All right of way to be acquired for this project shall be acquired to all property and easements needed for the above concernment. The City has obtained sufficient authority to concern and easements owned by state or local government. The City has obtained sufficient authority to concern and easements owned by state or local government. Acquisition Right of way was not acquired for this project.	ired in compliance with applionstruction project is vested onstruct and maintain the prents.	icable state and federal law. in the state or local oposed improvements on
Relocation No persons or businesses were required to move or model. All persons and businesses that were required to move been provided relocation assistance in compliance with	e or move personal property	from the project right of way have
Demolition		
☐ No structures or improvements, including encroachmen	nts, required removal from t	ne project right of way.
All structures and/or improvements, including encroach compliance with applicable state and federal law, or will		
Asbestos Abatement		
oxtimes No structures or improvements requiring asbestos abat	tement were located on the	project right of way.
Asbestos abatement of buildings and/or structures, includen completed in compliance with applicable state and	nd federal law, or will be incl	uded in the construction contract.
Submitted by Local Agency: Title: City Right-of-Way & Map Coordinator	pping / City Transportation E	ngineering Manager Date:

CITY OF TAMPA

RIGHT OF WAY Page 2 of 2

INITIAL DESIGN BUILD CERTIFICATION WITH EXCEPTION(S)

Exception(s) to the above statements and time frame(s) for the exception(s) to be cleared or removed are described as follows:

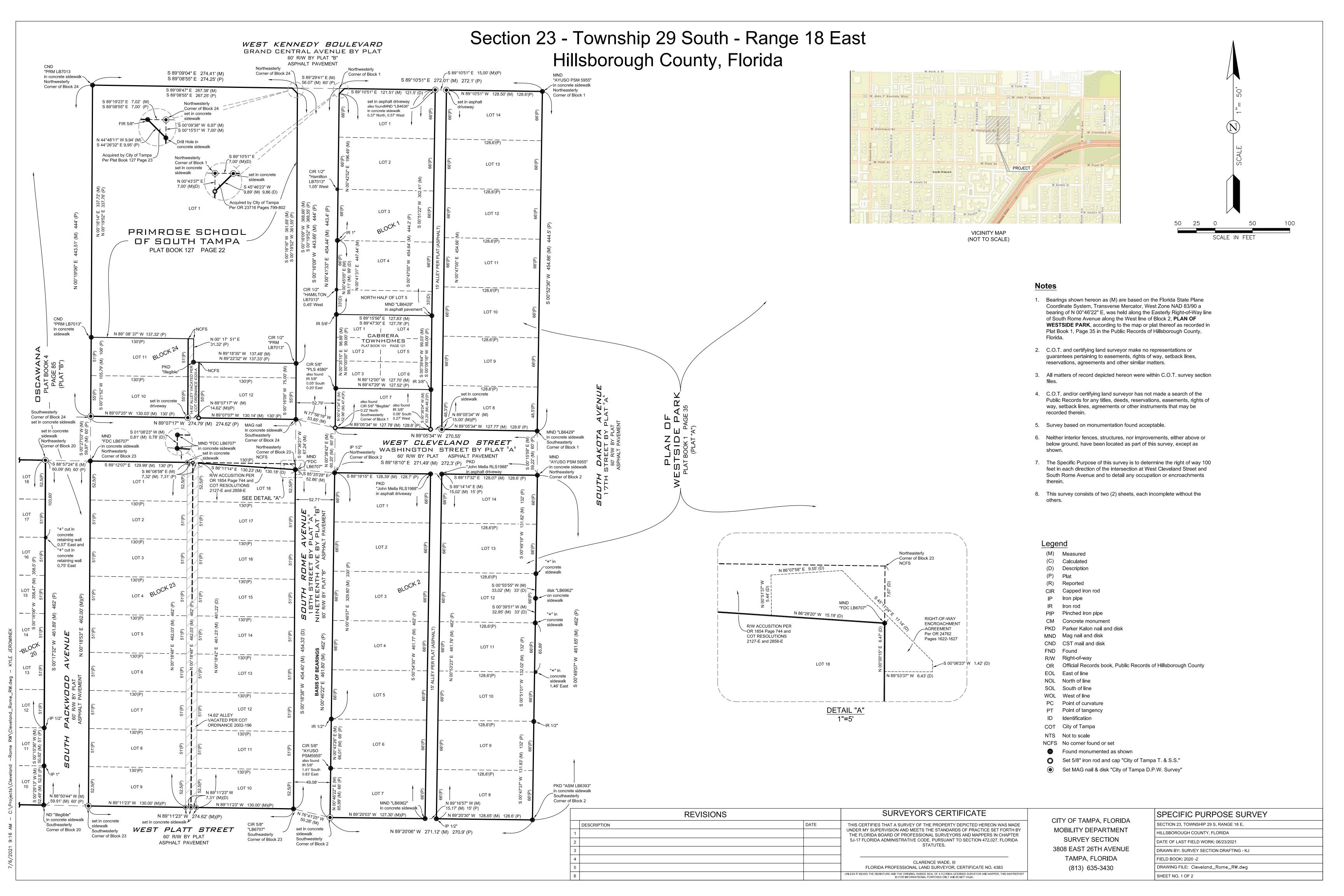
There are some areas of nonsanctioned, existing parking encroachments in the public rights-of-way. The adjacent property owners will be notified and these uses will be removed, prior to construction activity in the area.
 Elevated Interstate I-275 intersects this segment of Rome Ave., north of La Salle Street and south of W. Green Street. The FDOT will be contacted prior to construction on the City road below the interstate.
 The throats of intersecting side streets are included in this rights-of-way certification.

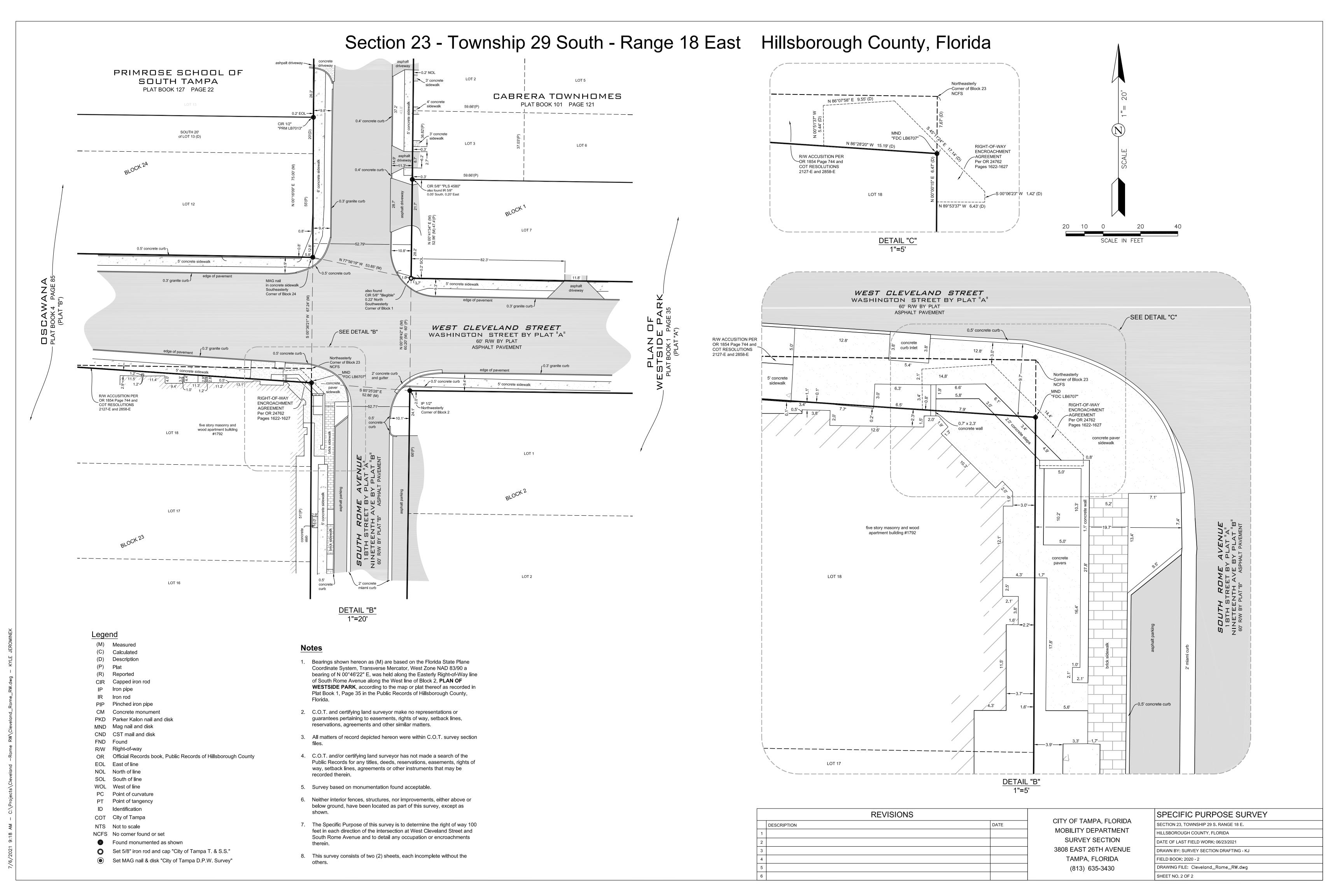
Certified by FHWA:

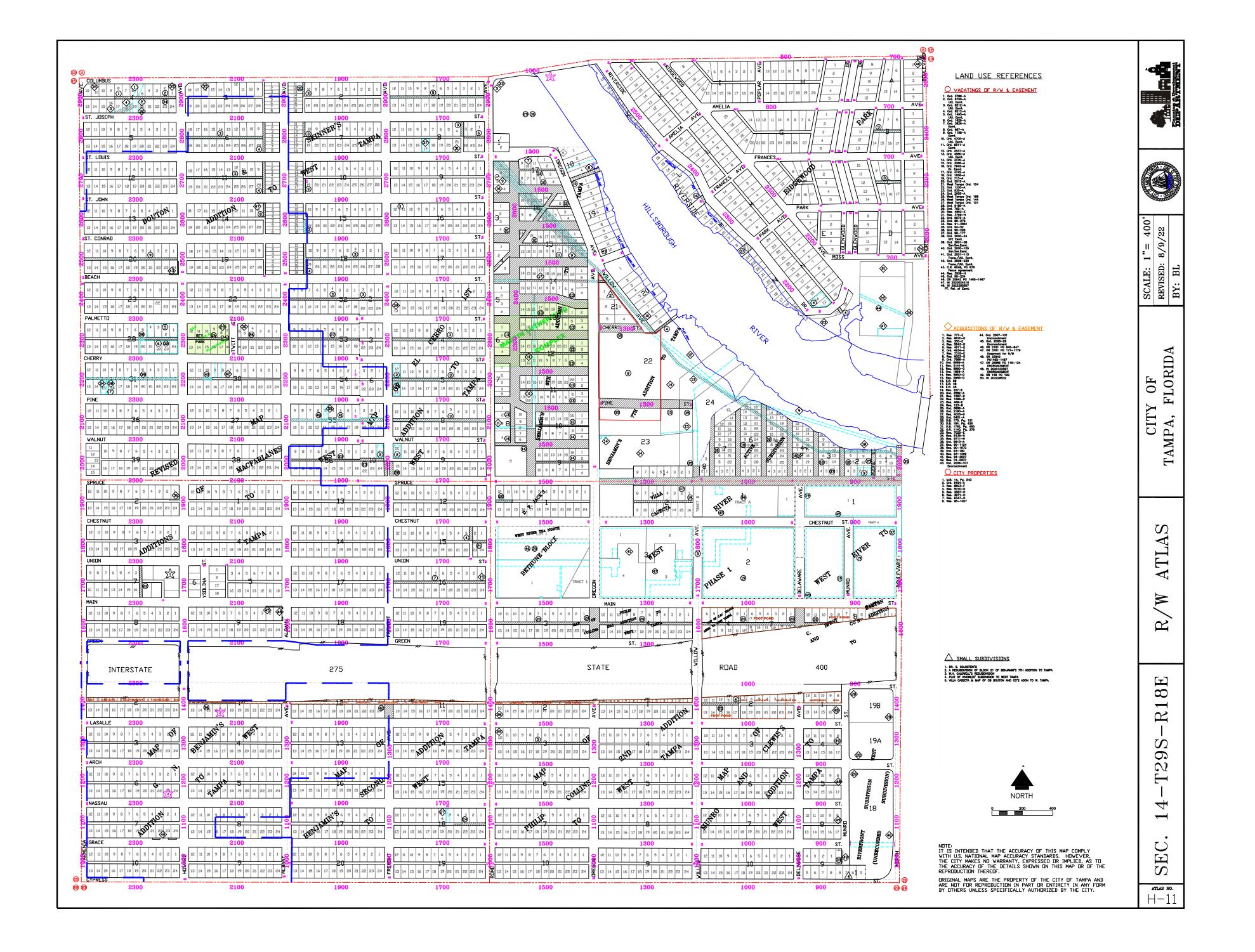
Title: FHWA Division ROW Manager

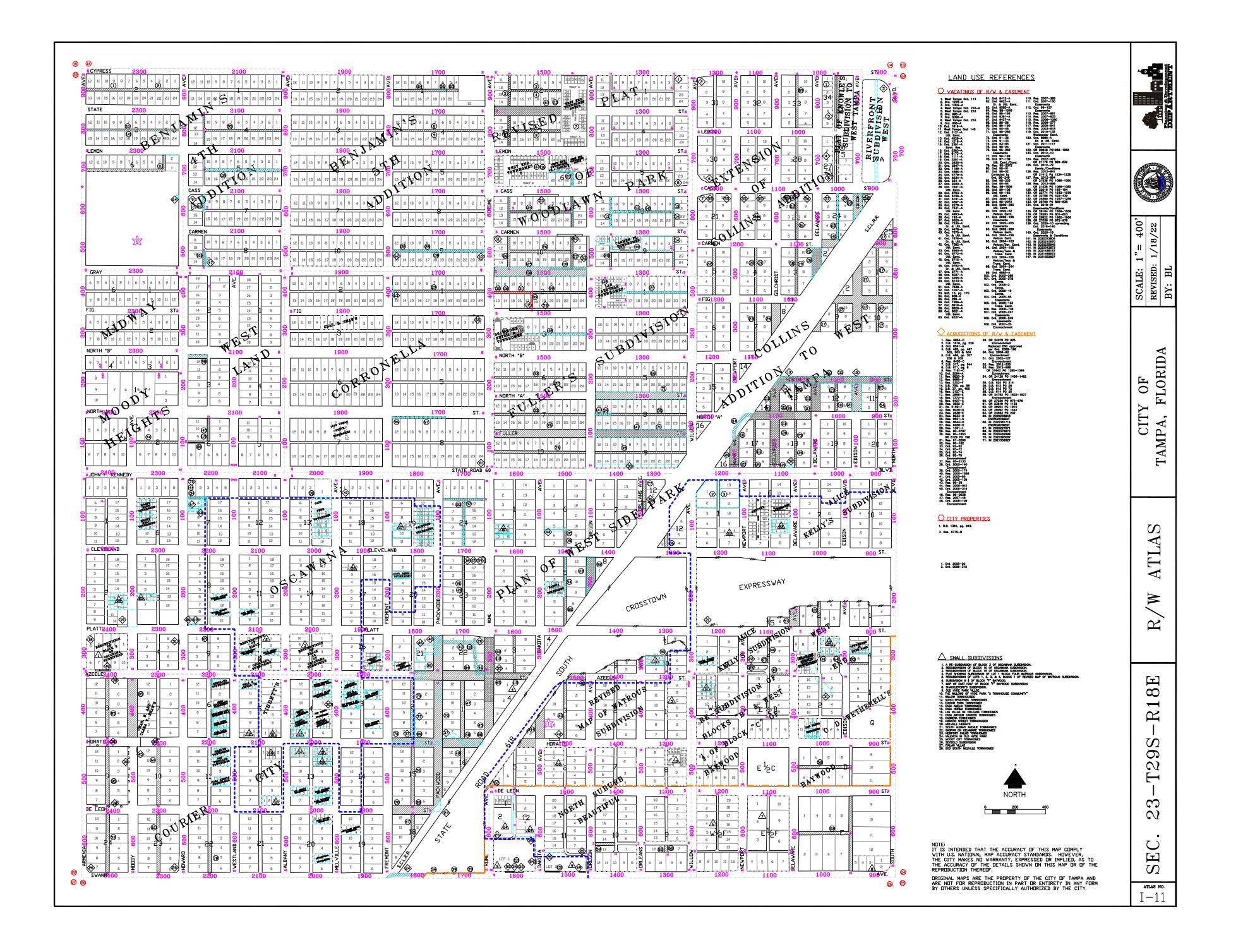
Date:

FHWA's Comments:









WEST RIVER

Section 14, Township 29 South, Range 18 East, City of Tampa, Hillsbrough County, Florida

ROME YARD

2. This survey is limited to above ground visible improvements along and near the boundary lines, except as shown hereon, and that nothing below the ground was located including, but not limited to foundations (footings), utilities, etc.

1. Easements, rights-of-ways, set back lines, reservations, agreements and other similar matters taken from Chicago Title Insurance Company, File Number: 9608439 with an effective date of September 03, 2021 at: 11:00 P.M. Revised September 23, 2021, and issued by Bilzin Sumberg

3. Bearings shown hereon are based on the East right of way of North Rome Avenue, having a grid bearing of N.00°50'28"E. the grid bearings and coordinates as shown hereon refer to the State Plane Coordinate System, North American Horizontal Datum of 1983 (NAD 83-1990 adjustment) for the West Zone of Florida, as established from a RTK GPS network.

4. This survey is intended to be displayed at 1" = 40' or smaller.

SURVEYOR'S NOTES:

5. The subject parcel lies in Flood Zone "X", according to Flood Insurance Rate Map, Map No. 12057C0353H for Hillsborough County, Community No. 120114, Hillsborough County, Florida, dated August 28, 2008 and issued by the Federal Emergency Management Agency. Lines shown have been digitally translated from DFIRM database information supplied by the FEMA Map Service Center (https://msc.fema.gov).

6. Use of this survey for purposes other than intended, without written authorization, will be at the user's sole risk and without liability to the surveyor. Nothing hereon shall be construed to give any rights or benefits to anyone other than those certified to.

7. On this drawing, certify means to state or declare a professional opinion of conditions regarding those findings or facts which are the subject of the certification and does not constitute a warranty or guarantee, either implied or expressed. This certification is only for the lands as described. This certification is not a certificate of title, easements, zoning, or freedom of encumbrances.

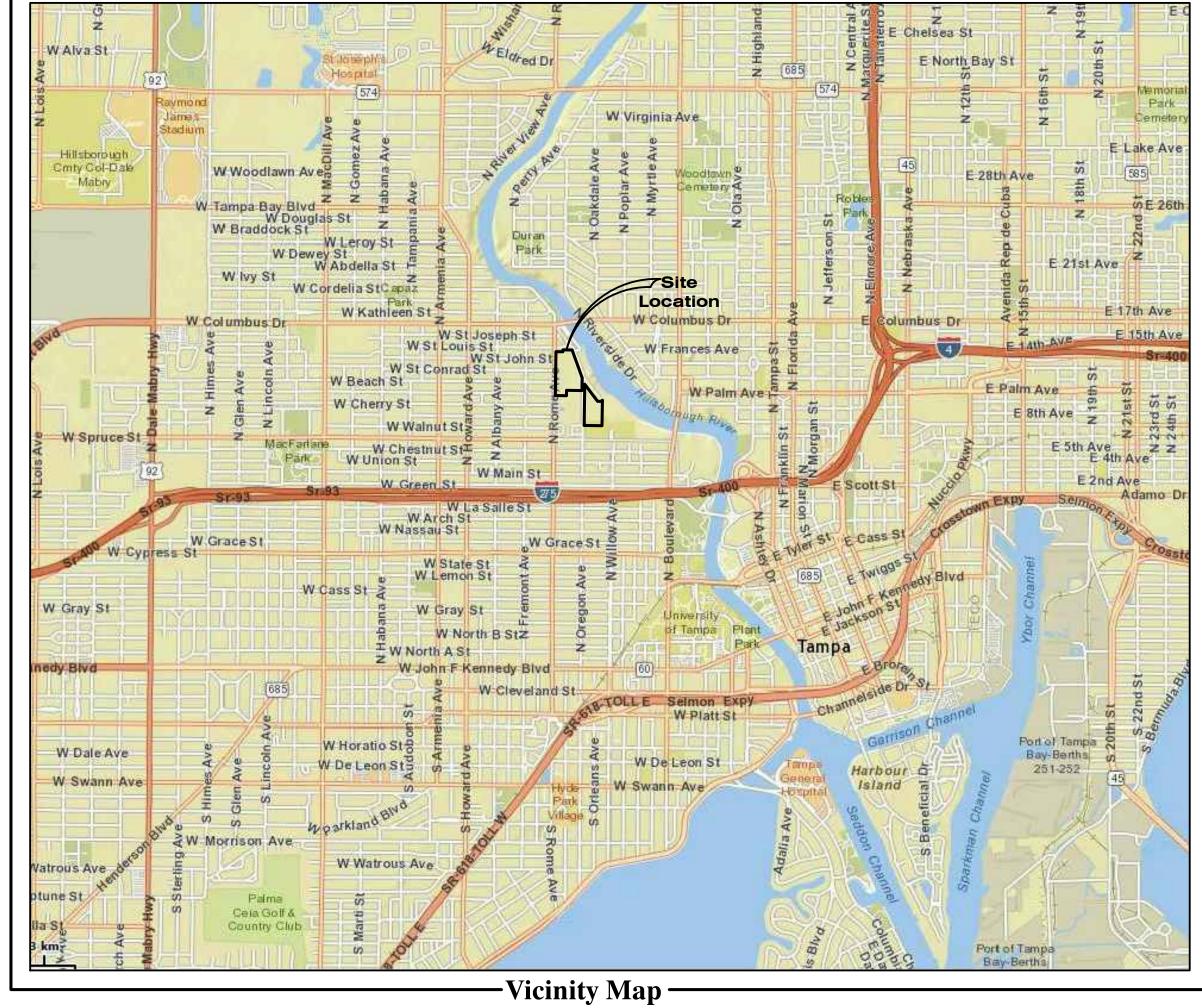
SCHEDULE BII - EXCEPTIONS: CHICAGO TITLE INSURANCE COMPANY

Item 5: Restrictions, covenants, conditions, easements and other matters as contained on the Plat of BENJAMIN'S 6th ADDITION TO TAMPA, recorded in Plat Book 27, Page 96, of the Public Records of Hillsborough County, Florida; affected by Ordinance NO. 6511-79 vacating, closing, discontinuing that part of Beech Street between Rome Avenue and Oregon Avenue, recorded in Official Records Book 3183, Page 1941. (Parcel 1) Shown Hereon.

Item 6: Restrictions, covenants, conditions, easements and other matters as contained on the Plat of BENJAMIN'S 7th ADDITION TO TAMPA, recorded in Plat Book 26, Page 24, of the Public Records of Hillsborough County, Florida; affected by Ordinance No. 94-52 by City Council, City of Tampa vacating, closing, discontinuing and abandoning rights of ways (streets and alleys) including portions of Cherry and Pine Streets, recorded in Official Records Book 7337, Page 403. (Parcel 2) Shown Hereon.

Item 7: Easement in favor of the City of Tampa, re: Sanitary Sewer lines, filed November 15, 1954, recorded in Deed Book 1835, page 194, of the Public Records of Hillsborough County, Florida. Shown Hereon.

Items 8&9: Not a Matter of Survey.



—Vicinity Map -Not to Scale

	Sheet Index
1	Cover Sheet, Certification & Vicinity Map
2	Boundary Survey & Legal Description
3-4	Occupation Location

SURVEYOR'S CERTIFICATION:

Chicago Title Insurance Company; Bilzin Sumberg Baena Price & Axelrod LLP+ Vivid Consulting Group, LLC

This is to certify that this map or plat and the survey on which it is based were made in accordance with the 2021 Minimum Standard Detail Requirements for ALTA/NSPS Land Title Surveys, jointly established and adopted by ALTA and NSPS, and includes items 1.3, 4, 13 & 14 of Table A thereof. The field work was completed on September 17, 2021.

GEOPOINT SURVEYING, INC

Florida Professional Surveyor and Mapper # 6506

PROJECT: ROME YARD DATE OF LAST FIELD SURVEY PHASE: ALTA/ NSPS Land Title Survey DRAWN: LWJ DATE: 09/17/21 CHECKED BY: JMG SURVEYOR'S CERTIFICATE P.CHIEF: MM | FIELD | BOOK: 39-2021-Pages: 17 - 18 This certifies that a survey of the hereon described property DATA FILE: WESTRIVER-COT-MM(88) was made under my supervision and meets the Standards of Practice set forth by the Florida Board of Professional REVISIONS Surveyors & Mappers in Chapter 5J-17.050, Florida DESCRIPTION Administrative Code, pursuant to Section 472.027,

ALTA / NSPS LAND TITLE SURVEY **BOUNDARY SURVEY** PREPARED FOR

September 17, 2021

NOT VALID WITHOUT THE

IGNATURE AND THE

ORIGINAL RAISED SEAL OF

A FLORIDA LICENSED

SURVEYOR AND MAPPER

Vivid Consulting Group LLC LOCATED IN Section 14, Township 29 S., Range 18 E. Hillsborough County, Florida

♥GAINESVILLE

LAKELAND

SARASOTĄ

CORAL

DAYTONA

BEACH

FT.PIERCE

FT.LAUDERDALE

MIAMI

CEDAR

KEY

CLEARWATER

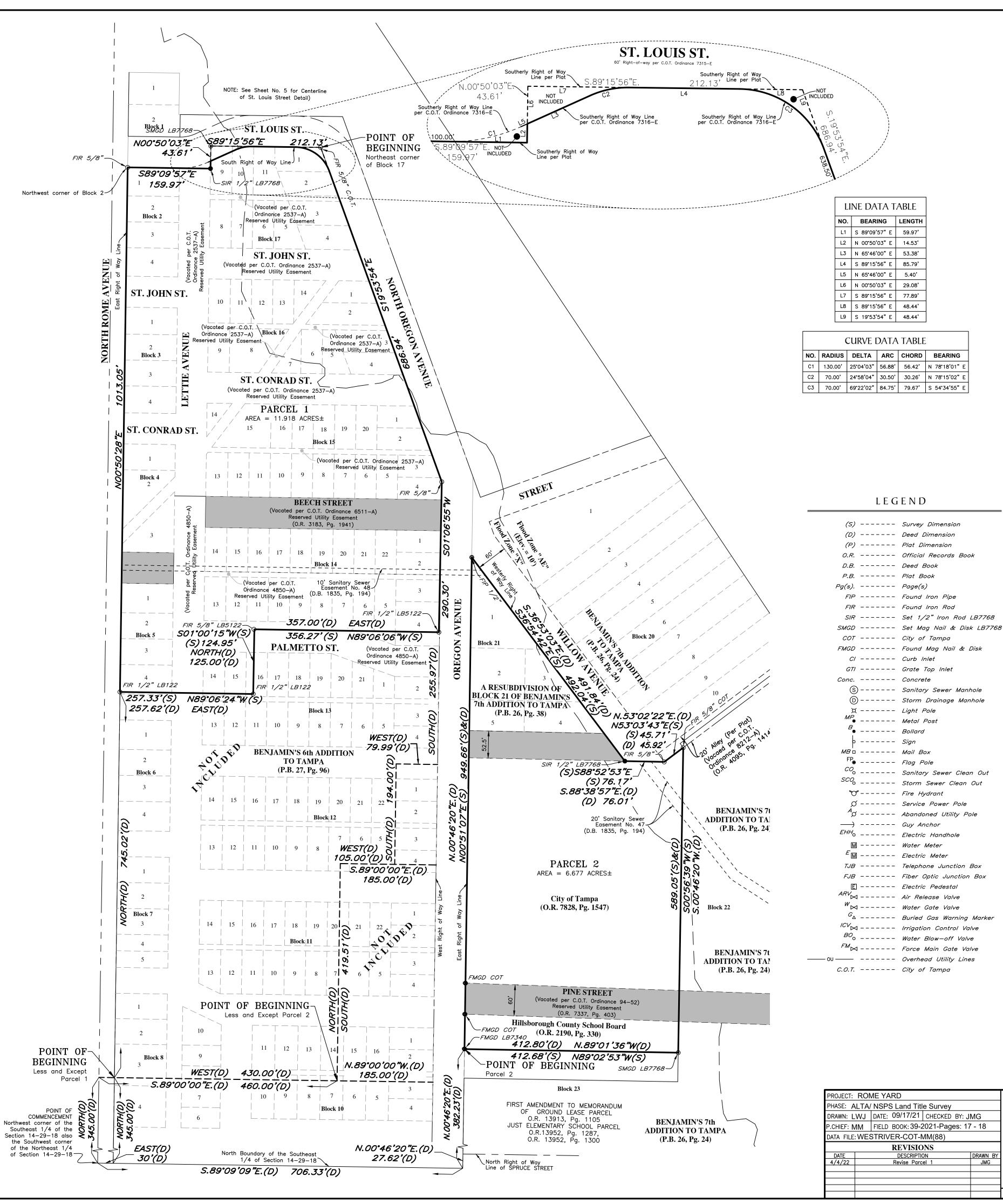
ST. PETERSBURG

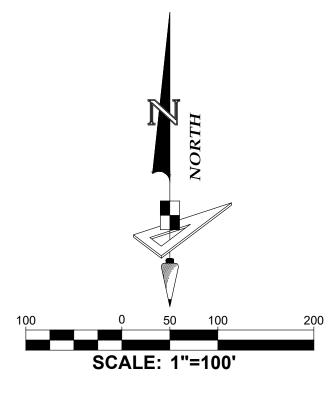
213 Hobbs Street Tampa, Florida 33619 www.geopointsurvey.com Licensed Business No.: LB 7768

SHEET NUMBER: **01** of **05** FILE PATH: P:\WEST RIVER TAMPA\SURVEY\ROME YARD-BS-SHTS-1&2.DWG PLOTTED BY: JACK GREENE ON: 4/7/2022 1:51 PM LAST SAVED BY: JACKG ON: 4/7/2022 10:47 AM

Phone: (813) 248-8888

Fax: (813) 248-2266





DESCRIPTION

The Land is described as follows:

PARCEL 1:

DESCRIPTION: Blocks 2 through 7, inclusive, ALSO Lots 1, 2, 3, 8, 9 and 10, LESS the South 15.00 feet of said Lots 3 and 8, Block 8, ALSO the North 10.00 feet of Lots 3, 5, 6, 7, 8 and 9, Block 10, ALSO Lots 1 and 2 and Lots 10 through 16, inclusive, Block 10, ALSO Blocks 11 through 17 inclusive, AND ALSO all vacated streets and alleys included therein, of BENJAMIN'S 6TH ADDITION TO TAMPA, according to the plat thereof as recorded in Plat Book 27, Page 96, of the Public Records of Hillsborough County, Florida.

LESS AND EXCEPT THE FOLLOWING DESCRIBED PARCEL:

BEGINNING 345 feet North of and 30 feet East of the Southwest corner of the Northeast 1/4 of Section 14, Township 29 South, Range 18 East, Hillsborough County, Florida, run thence North, 745.02 feet; thence East, 257.62 feet; thence North, 125.00 feet; thence East, 357.00 feet; thence South, 255.97 feet; thence West, 79.99 feet; thence South, 194.00 feet; thence West, 105.00 feet; thence South, 419.51 feet; thence West, 430.00 feet to the POINT OF BEGINNING.

ALSO LESS AND EXCEPT THE FOLLOWING DESCRIBED PARCEL:

Commence at the Southwest corner of the Northeast 1/4 of Section 14, Township 29 South, Range 18 East, Hillsborough County, Florida, run thence North, 345.00 feet; thence S.89°00'00"E., 460.00 feet, to the POINT OF BEGINNING; thence North, 419.51 feet; thence S.89°00'00"E., 185.00 feet, to a point on the West right-of-way line of OREGON AVENUE, as shown on the aforesaid plat of BENJAMIN'S 6TH ADDITION TO TAMPA; thence along said West right-of-way line, South, to a point which lies S.89°00'00"E., 185.00 feet from the POINT OF BEGINNING; thence N.89°00'00"W. 185.00 feet to the POINT OF BEGINNING.

THE ABOVE ALSO KNOWN AS:

DESCRIPTION: ALL of, or a portion of Blocks 2 through 5, inclusive and Blocks 13 through 17, inclusive, TOGETHER WITH all of the vacated alleys and rights-of-way lying within or abutting said lots, of BENJAMIN'S 6th ADDITION TO TAMPA, according to the plat thereof as recorded in Plat Book 27, Page 96, of the Public Records of Hillsborough County, Florida, and being more particularly described as follows:

BEGINNING at the Northeast corner of the aforesaid Block 17, run thence along the Westerly right-of-way line of NORTH OREGON AVENUE, as shown on the aforesaid plat of BENJAMIN'S 6th ADDITION TO TAMPA, the following two (2) courses: 1) S.19°53'54"E., a distance of 686.94 feet; 2) S.01°06'55"W., a distance of 290.30 feet; thence N.89°06'06"W., a distance of 356.27 feet; thence S.01°00'15"W., a distance of 124.95 feet; thence N.89°06'24"W., a distance of 257.33 feet, to a point on the East right-of-way line of NORTH ROME AVENUE, as shown on the aforesaid plat of BENJAMIN'S 6th ADDITION TO TAMPA; thence along said East right-of-way line, N.00°50'28"E., a distance of 1013.05 feet, to the Northwest corner of the aforesaid Block 2; thence along the South right-of-way line of the aforesaid NORTH OREGON AVENUE, thence following three (3) courses: 1) S.89°09'57"E., a distance of 159.97 feet; 2) N.00°50'03"E., a distance of 43.61 feet; 3) S.89°15'56"E., a distance of 212.13 feet, to the POINT OF BEGINNING.

LESS AND EXCEPT that portion of the right-of-way for ST. LOUIS STREET, per City of Tampa Ordinance 7315-E, described as follows:

That part of Lots 1, 9 and 10, Block 17, **BENJAMIN'S 6th ADDITION TO TAMPA**, a subdivision of record in Plat Book 27, Page 96, Public Records of Hillsborough County, Florida, lying within 30.00 feet of the centerline of construction (Line "B") of St. Louis Street and North Oregon Avenue, City of Tampa, Department of Public Works File No. B-5-10, said centerline of construction (Line "B") being described and located as

Begin at a point on the Southerly projection of the Westerly boundary of Block 1 of said BENJAMIN'S 6th ADDITION TO TAMPA, at a point bearing South 00°50'42" West (Assumed Bearing) from the Southwest corner of said Block 1; run thence South 89°08'58" East, a distance of 100.01 feet, to the beginning of a curve concave to the Northwesterly, having a radius of 100.00 feet; run thence Northeasterly, along said curve 43.75 feet, through a central angle of 25°04'03", to the end of curve; thence run North 65°46' 59" East, 58.21 feet, to the beginning of a curve concave to the Southeasterly, having a radius of 100.00 feet; run thence Northeasterly, along said curve 43.75 feet, through a central angle of 25°04'03", to the end of curve; thence South 89°08'58" East, 85.43 feet, to the beginning of a curve concave to the Southwesterly, having a radius of 100.00 feet; thence run Southeasterly, along said curve 120.89 feet, through a central angle of 69°16'00", to the end of curve; thence South 19°52'58" East, 100.09 feet, to a point 30.00 feet distant, on a bearing of South 70°07'02" West from the most Southerly corner of Lot 3, Block 18, in said BENJAMIN'S 6th ADDITION TO TAMPA.

Containing 11.918 acres, more or less.

PARCEL 2:

That parcel of land lying in part of Blocks 21, 22, & 23 of BENJAMIN'S SEVENTH (7TH) ADDITION, as recorded in Plat Book 26, Page 24, Hillsborough County, Florida, more particularly described as follows: Commence at the Northwest corner of the Southeast 1/4, Section 14, Township 29 South, Range 18 East, Thence along the North boundary of said Southeast 1/4, S 89°09'09"E, a distance of 706.33 feet; Thence N00°46'20"E 27.62 feet, to a point on the North right-of-way line of Spruce Street, and the East right-of-way line of Oregon Avenue; thence along said east right-of-way line, N00°46'20"E, 382.23 feet to the Point of Beginning; Thence continue N00°46'20"E 949.66 feet to its intersection with the Westerly right-of-way line of Willow Avenue; thence along said Westerly right-of-way line, S36°53'03"E, 491.84 feet to its intersection with the Southerly right-of-way line of Cherry Street; thence along said right of way line, S88°38'57"E, 76.01 feet; thence N 53°02'22 E, 45.92 feet; thence S 00°46'20"W, 589.05 feet; thence N89°01'36"W, 412.80 feet to the Point of Beginning.

Containing 6.677 acres, more or less.

PROJECT: ROME YARD PHASE: ALTA/ NSPS Land Title Survey DRAWN: LWJ DATE: 09/17/21 CHECKED BY: JMG P.CHIEF: MM | FIELD BOOK: 39-2021-Pages: 17 - 18 DATA FILE: WESTRIVER-COT-MM(88) **REVISIONS** DESCRIPTION

LEGEND

SEE SURVEYOR'S

CERTIFICATION

OT VALID WITHOUT TH IGNATURE AND THE ORIGINAL RAISED SEAL OF A FLORIDA LICENSED

SURVEYOR AND MAPPER

September 17, 2021

ALTA / NSPS LAND TITLE SURVEY **BOUNDARY SURVEY**

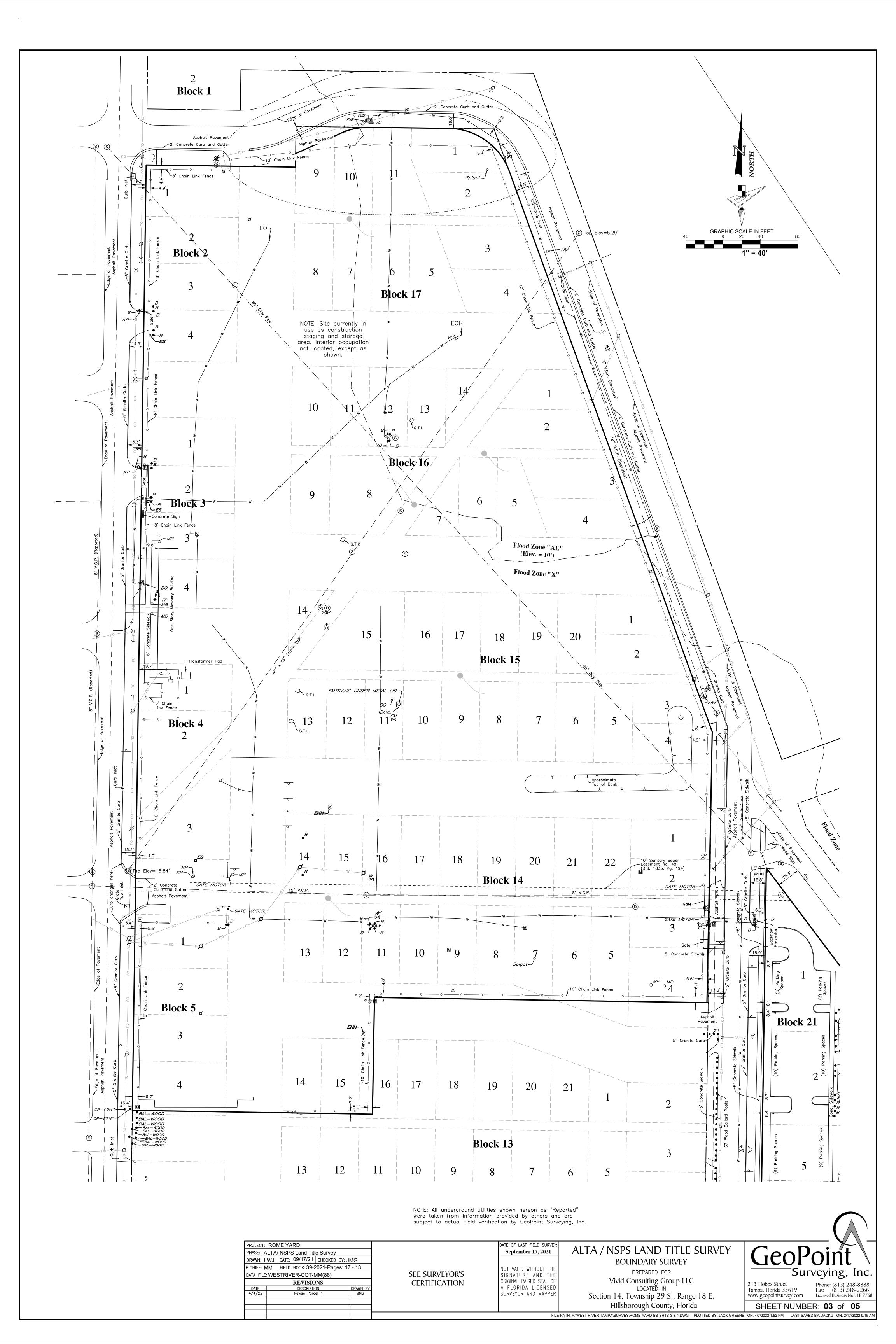
PREPARED FOR Vivid Consulting Group LLC LOCATED IN Section 14, Township 29 S., Range 18 E. Hillsborough County, Florida

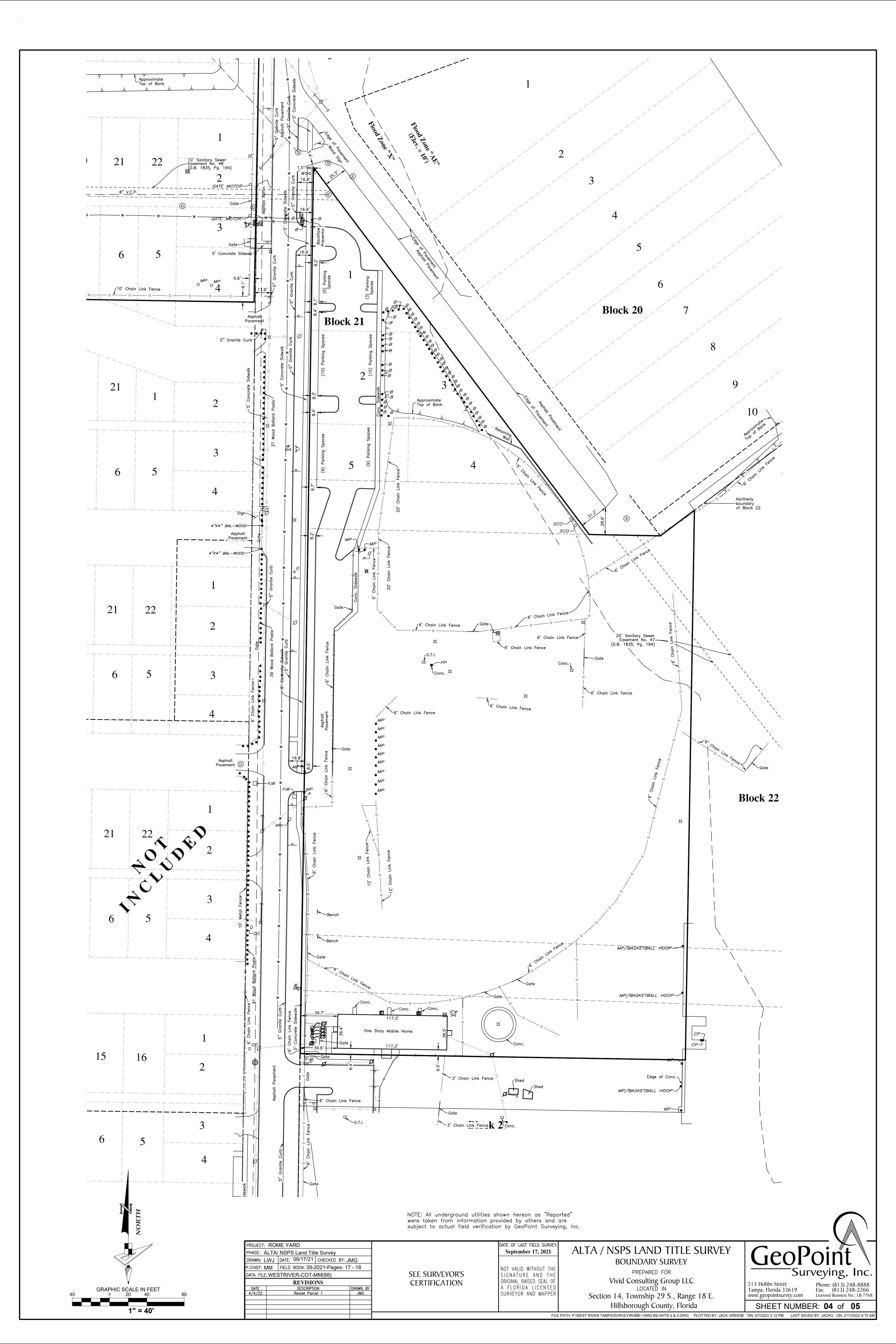


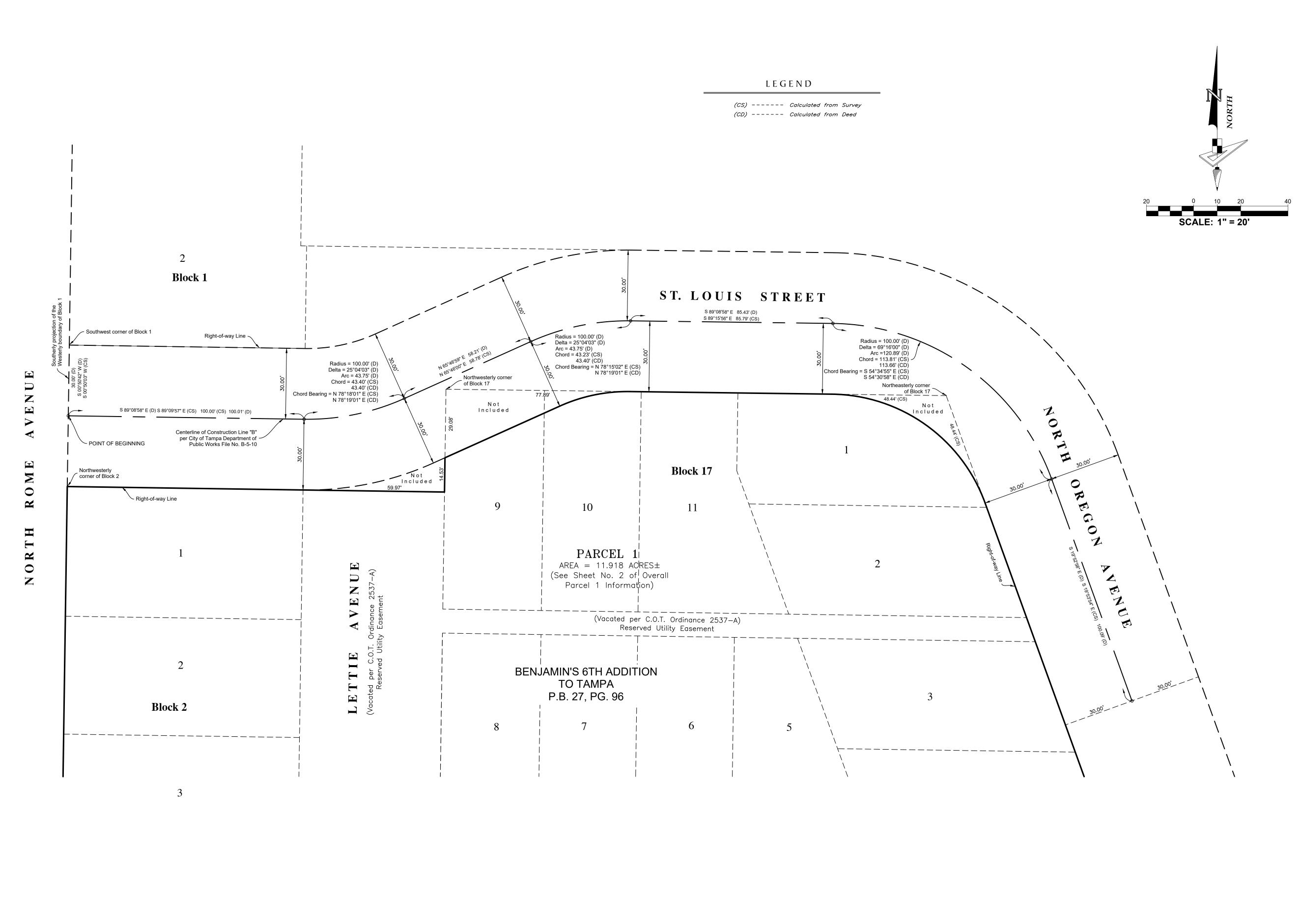
213 Hobbs Street Tampa, Florida 33619

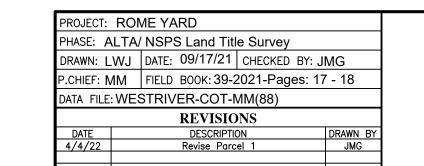
Phone: (813) 248-8888 Fax: (813) 248-2266 www.geopointsurvey.com Licensed Business No.: LB 7768

SHEET NUMBER: **02** of **05**









SEE SURVEYOR'S CERTIFICATION

NOT VALID WITHOUT THE SIGNATURE AND THE ORIGINAL RAISED SEAL OF A FLORIDA LICENSED

SURVEYOR AND MAPPER

ALTA / NSPS LAND TITLE SURVEY

BOUNDARY SURVEY


PREPARED FOR

Vivid Consulting Group LLC

LOCATED IN

Section 14, Township 29 S., Range 18 E.

Hillsborough County, Florida



213 Hobbs Street
Tampa, Florida 33619
www.geopointsurvey.com

Phone: (813) 248-8888
Fax: (813) 248-2266
Licensed Business No.: LB 7768

SHEET NUMBER: **05** of **05**

Project Commitment Record

STATE OF FLORIDA DEPARTMENT OF TRANSPORTATION

PROJECT COMMITMENTS RECORD

PROJECT DEVELOPM	MENT & E	NVIR	ONMEN [®]
------------------	----------	------	--------------------

Project Name:	TAMPA MUL	I-MODAL NETV	WORK & SAFET	Y IMPROVE	EMENTS BI	UILD - PHASE 4	Project Manager: Nina Mabilleau					FM# : 449008-4-54-01					
Environmental Do	ocument Type	X Type 1 CE	Type 2 CE	□EA	□EIS	□ NMSA □ SEIR	Environmental Do	cument App	roval Date:	TBD							
	Commitment						External Stakeholder	Env. Commit.? (yes/no)	Implementation Ph	ase	Status		Transmittal Date	Completion Date	Comments		
4	The most recent implemented to a	version of the USFV ssure that the Easte	VS <i>Standard Protecti</i> ern indigo snake will r	on Measures fo not be adverse	or the Eastern ly impacted by	Indigo Snake, will be the project.		Yes	Construction								
4	Management Pra	ctices (BMPs) include	ion will be avoided ar ding, but not limited to er techniques identific	o, construction	phasing, sedi	ment barriers, floating		Yes	Construct	ion							
DESIGN Project Name:				_			Project Manager	::			FM	#:					FAP#:
Project Segment Number	nt Commitment			External Stakeholder	Env. Commitment? (yes/no)	Confirmed no impact to Env. Commit. (yes/no)	Commit- ment Approval Date	Implementation Phase	Status		Trans-mittal Date	Comple- tion Date	Comments				
RIGHT OF WAY Project Name:					Project Manager	::			FM:	#:					FAP#:		
Project Segment Number	Commitment						External Stakeholder	Env. Commit- ment? (yes/no)	Confirmed Commit- Implementation no impact to Env. Commit. Approval (yes/no) Date			Status			Trans-mittal Date	Comple- tion Date	Comments
															<u> </u>		
CONSTRUCTIO Project Name:	ON			_			Project Manager	: <u> </u>			FM	#:					FAP#:
Project Segment Number	Commitment						External Stakeholder	Env. Commit- ment? (yes/no)	Confirmed no impact to Env. Commit. (yes/no)	Commit- ment Approval Date	Implementation Phase	Status			Trans-mittal Date	Comple- tion Date	Comments
OPERATION & MAINTENANCE Project Name:				Project Manager	:			 FM:	#:					FAP#:			
Project Segment Number	Commitment						External Stakeholder	Env. Commit- ment? (yes/no)	Confirmed no impact to Env. Commit. (yes/no)	Commit- ment Approval Date	Implementation Phase	Status				Comple- tion Date	Comments